

#### PMI PROPERTY SOLUTIONS

# RENTAL PROPERTY ANALYSIS REPORT

## 2142 West 15th Street. JACKSONVILLE FL 32209

This report provides an in-depth comparison of **2142 West 15th Street. JACKSONVILLE FL 32209** and other properties in the area. Powered by RentRange®, this report gives you valuable insight for discerning investment property analysis.

#### RENTRANGE ESTIMATE

\$ 930

**CONFIDENCE SCORE** 

91.0 %

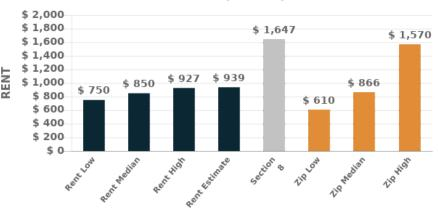
### **EST PROPERTY VACANCY RATE**

1.44 %



Report Date: 10/24/2019 Versions: R34.A3

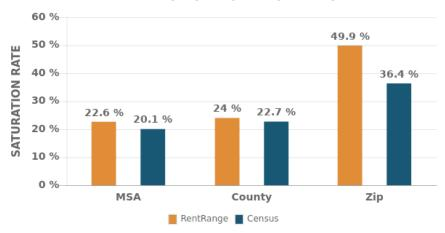
#### RENTAL BENCHMARKS



#### DAYS ON MARKET VS VACANCY IN COUNTY



#### RENTAL SATURATION BENCHMARKS

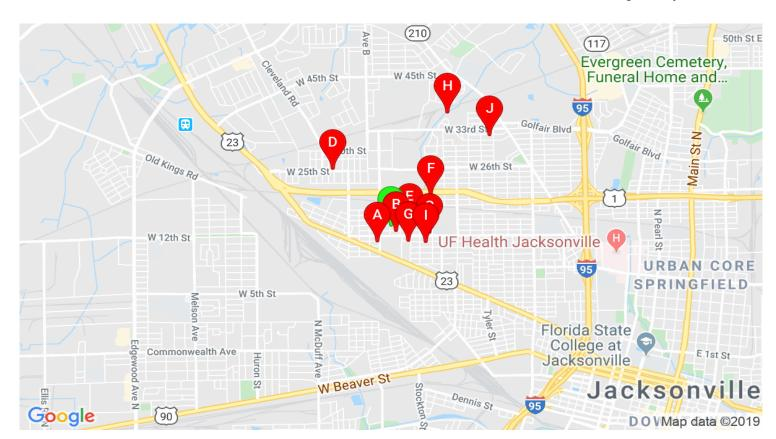




## **COMPARABLE FOR-RENT PROPERTIES**

## 2142 West 15th Street. JACKSONVILLE FL 32209

	SQ/FT	Bed	Eath	Q Dist	Type	্ৰ Rent
A: 2208 W 12TH ST JACKSONVILLE FL 32209	805	3	1	0.18 mi.	Single Family	\$ 785
B: 2118 W 14TH ST JACKSONVILLE FL 32209	1,165	3	2	0.06 mi.	Single Family	\$ 915
C: 1953 W 13TH ST JACKSONVILLE FL 32209	1,050	3	1	0.32 mi.	Single Family	\$ 825
D: 2481 W 25TH ST JACKSONVILLE FL 32209	1,136	3	1	0.7 mi.	Single Family	\$ 895
E: 2043 W 15TH ST JACKSONVILLE FL 32209	700	2	1	0.15 mi.	Single Family	\$ 700
F: 3020 PULLMAN AVE JACKSONVILLE FL 32209	1,348	4	1.5	0.42 mi.	Single Family	\$ 950
G: 2052 W 12TH ST JACKSONVILLE FL 32209	1,020	3	1	0.19 mi.	Single Family	\$ 850
H: 4520 BESSIE CIR W JACKSONVILLE FL 32209	805	3	1	1.1 mi.	Single Family	\$ 800
I: 1966 W 12TH ST JACKSONVILLE FL 32209	936	2	1	0.32 mi.	Single Family	\$ 750
J: 1556 W 32ND ST JACKSONVILLE FL 32209	1,196	4	1	1.14 mi.	Single Family	\$ 925

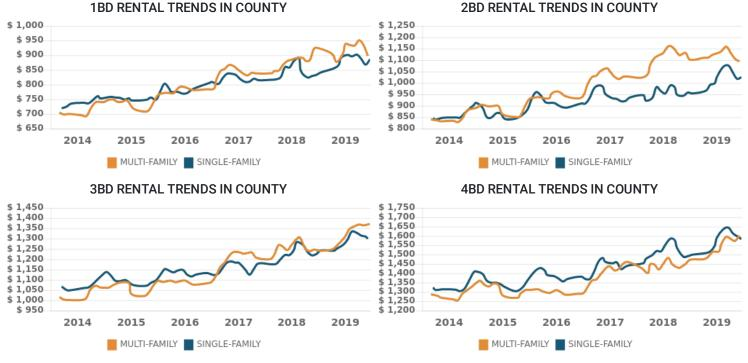


RentRange® estimates are based upon the subject property being in average condition and with average amenities. Property condition, amenities/upgrades/incentives & furnishings offered, preparation/cleaning time between tenants, marketing channels used to find tenants, and time of year for lease all play significant factors in the vacancy term. RentRange provides rental data (including rental estimates) to you for your information purposes only. Such rental data is based on limited data sets that may change at any time in our sole discretion. We do not have any obligation to keep the rental data up to date, nor do we make any representation or warranty of any kind, express or implied, as to the completeness, accuracy, reliability, suitability or availability of such rental data or the underlying data sets. The rental data is not intended to constitute, and in fact does not constitute, financial, investment, tax or legal advice. Any reliance on or other use of such rental data by you is at your sole risk. Copyright 2009-2019 RentRange LLC, unauthorized use, duplication, redistribution or disclosure is prohibited by law.



## **COUNTY RENT TRENDS BY BEDROOM & TYPE**

2142 West 15th Street.
JACKSONVILLE FL 32209



### MEDIAN HOUSING RENTAL RATES IN JACKSONVILLE, FL

TYPE	MEDIAN RENT	SECTION 8	AVG SQFT	\$/SQFT
1BD SINGLE-FAMILY in JACKSONVILLE	\$ 865	\$ 798	838	\$ 0.91
1BD MULTI-FAMILY in JACKSONVILLE	\$ 872	\$ 798	843	\$ 1.01
2BD SINGLE-FAMILY in JACKSONVILLE	\$ 1,004	\$ 973	1,046	\$ 0.89
2BD MULTI-FAMILY in JACKSONVILLE	\$ 1,073	\$ 973	1,063	\$ 0.98
3BD SINGLE-FAMILY in JACKSONVILLE	\$ 1,298	\$ 1280	1,457	\$ 0.88
3BD MULTI-FAMILY in JACKSONVILLE	\$ 1,367	\$ 1280	1,299	\$ 0.93
4BD SINGLE-FAMILY in JACKSONVILLE	\$ 1,594	\$ 1647	1,957	\$ 0.78
4BD MULTI-FAMILY in JACKSONVILLE	\$ 1,656	\$ 1647	1,804	\$ 0.83



## **AREA GROSS YIELD & RENTAL TRENDS**

2142 West 15th Street. JACKSONVILLE FL 32209

#### GROSS YIELD PERCENTAGES OF 10 NEAREST ZIP CODES

ZIP CODES	GROSS YIELD %	MEDIAN RENT
32209	20.39 %	\$ 866
32208	12.89 %	\$ 953
32254	20.31 %	\$ 920
32206	17.24 %	\$ 893
32204	9.11 %	\$ 1,308
32202	14.7 %	\$ 1,254
32205	9.83 %	\$ 1,195
32207	8.55 %	\$ 1,272
32277	9.63 %	\$ 1,304
32211	10.33 %	\$ 1,195

#### **RENTAL TREND SUMMARY**

TYPE	1 MONTH CHANGE	3 MONTH CHANGE	12 MONTH CHANGE
Zip Code 32209	\$ 24 👚	\$ 5	\$ 67
City of JACKSONVILLE	\$3 🕇	\$6	\$ 65
County of DUVAL	\$-10 <b>\</b>	\$-28 <b>-</b>	\$ 65 👚
State of FL	\$ 5 👚	\$ 10 👚	\$ 85 👚

### **Data Sources**

Rental comparables are collected from a national network of strategic resources that include but are not limited to: rental data aggregators, residential property managers, real estate investment enterprises, real estate technology providers and MLSs. We do not deploy screen-scrapers or bots to acquire protected or copyrighted data from the web. Our information is acquired in accordance with the resources terms of use and/or through licensed data-usage agreements.



## **DATA DICTIONARY**

2142 West 15th Street. JACKSONVILLE FL 32209

CENSUS COUNTRY SATURATION	Estimated percentage of renter-occupied units versus owner-occupied units as reported by U.S. Census / American Community Survey within the geography searched. Census estimates rental saturation for 1-4 unit properties and rental saturation for 5+ unit properties. The most recent Census data is from at least 21 months ago.
CONFIDENCE SCORE	Predictor of the accuracy of the final RentRange Rental Estimate based on numerous factors, including location of the subject, its physical characteristics, neighborhood characteristics, market conditions, and the similarity of the comparable properties to the subject property
CUSTOM COUNTY SATURATION	Estimated percentage of renter-occupied units versus owner-occupied units as reported by RentRange within the geography searched. RentRange estimates rental saturation for single-family detached properties only.
CUSTOM COUNTY VACANCY	Estimated vacancy rate as reported by RentRange uses both public and proprietary information within the geography searched. Custom vacancy is for either single-family detached or multi-family depending on the report type.
DAYS ON MARKET	Days on market measures the average number of days the property has been listed for rent in that geography.
DAYS ON MARKET VS. VACANCY CHART IN COUNTY	Left Y axis shows days on market represented by bars, the right Y axis and curve line represent vacancy rate in the given county.
ESTIMATED PROPERTY VACANCY	RentRange's Estimated Property Vacancy is built from our proprietary aggregated analysis of geographic and property specific trends in each subject property's local area.
GROSS LIVING AREA (GLA)	Gross Living Area (GLA)is the total area of finished, above-grade residential space. It is calculated by measuring the outside perimeter of the structure and includes only finished, habitable, above-grade living space. Finished basements and unfinished attic areas are not included in total gross living area.
GROSS YIELD	Gross yield is calculated by dividing the total annual projected gross income by the total property price. Gross yield = gross income / total property price
HIGH/LOW RADIUS RENT	Rent amount for the top and bottom tenth percentiles in the radius searched for either the single-family detached or multi-family properties.
MEDIAN RADIUS RENT	Median rent amount for all matching comparable rentals within the radius searched.



## **DATA DICTIONARY**

## 2142 West 15th Street. JACKSONVILLE FL 32209

METROPOLITAN STATISTICAL AREA (MSA)	Metropolitan statistical areas are geographic entities delineated by the Office of Management and Budget (OMB) for use by Federal statistical agencies in collecting, tabulating, and publishing Federal statistics. A metro area contains a core urban area of 50,000 or more population. Each metro area consists of one or more counties and includes the counties containing the core urban area, as well as any adjacent counties that have a high degree of social and economic integration (as measured by commuting to work) with the urban core. Source:http://www.census.gov/population/metro.
MULTI-FAMILY	Includes apartments, condominiums, townhomes, duplexes, triplexes, and quadruplexes.
PRICE & RENT TREND IN COUNTRY	The left Y axis represents average asking home price in the county, the right Y axis represents asking rent amount, and the X axis details the year for the subject property type and number of bedrooms.
PROPERTY TYPE	If not specified, rental rates for single-family detached homes will be returned.
RADIUS SEARCHED	The distance in 0.5 mile increments of the search radius to return a statistically significant number of comparable rental properties.
RENTRANGE RENTAL ESTIMATE	RentRange® Rental Estimate for the subject property using our proprietary algorithm. The Rental Estimate assumes that the property is in average condition compared to the condition of the properties in the radius searched.
SECTION 8	County-level Section 8 rental amount for the number of bedrooms, provided by Housing & Urban Development (HUD).
SINGLE-FAMILY	Stand alone single-family home.